

Planning Committee

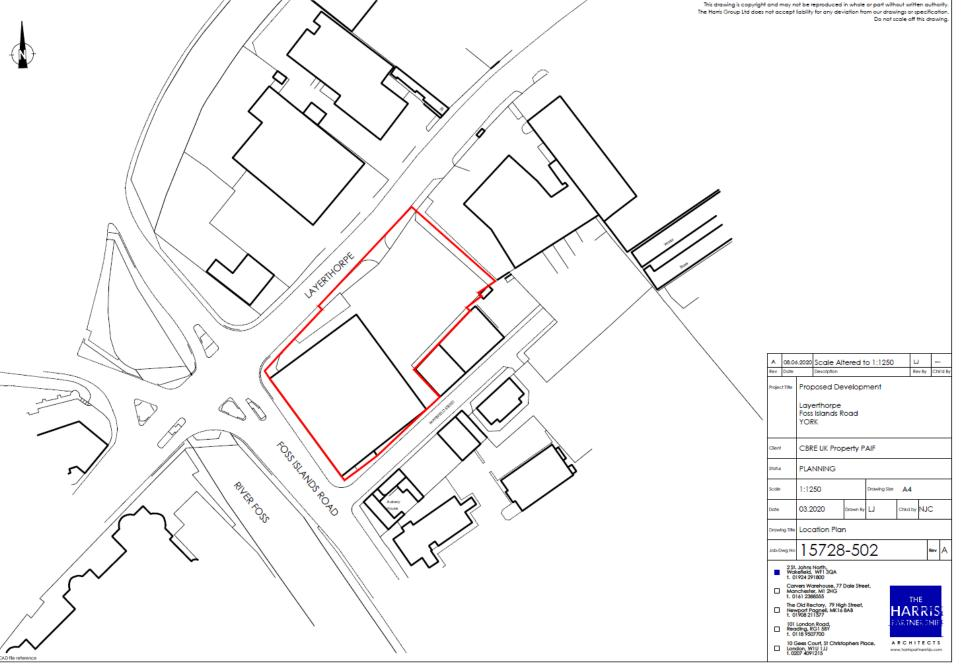
To be held remotely on 4th February at 4:30pm

20/00940/FULM – Former Carpetright, Layerthorpe, York

Erection of hotel with bar/restaurant, relocation of access and associated landscaping and car park following demolition of existing building

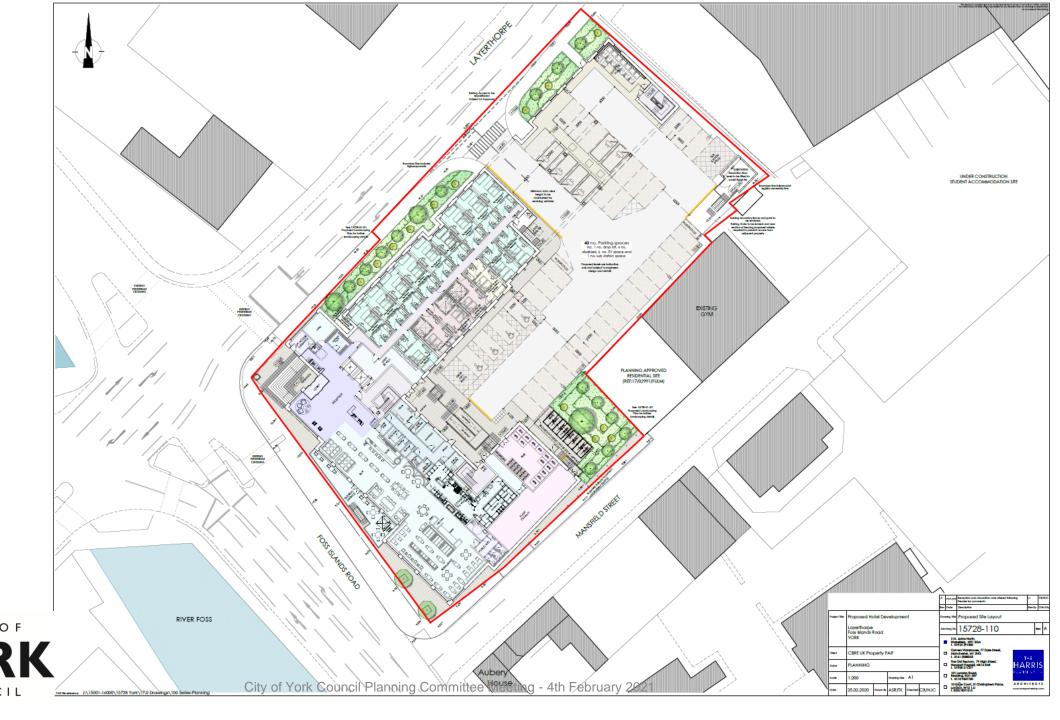


Site Location Plan






Proposed Site Layout Plan



Proposed Elevations A, B and C







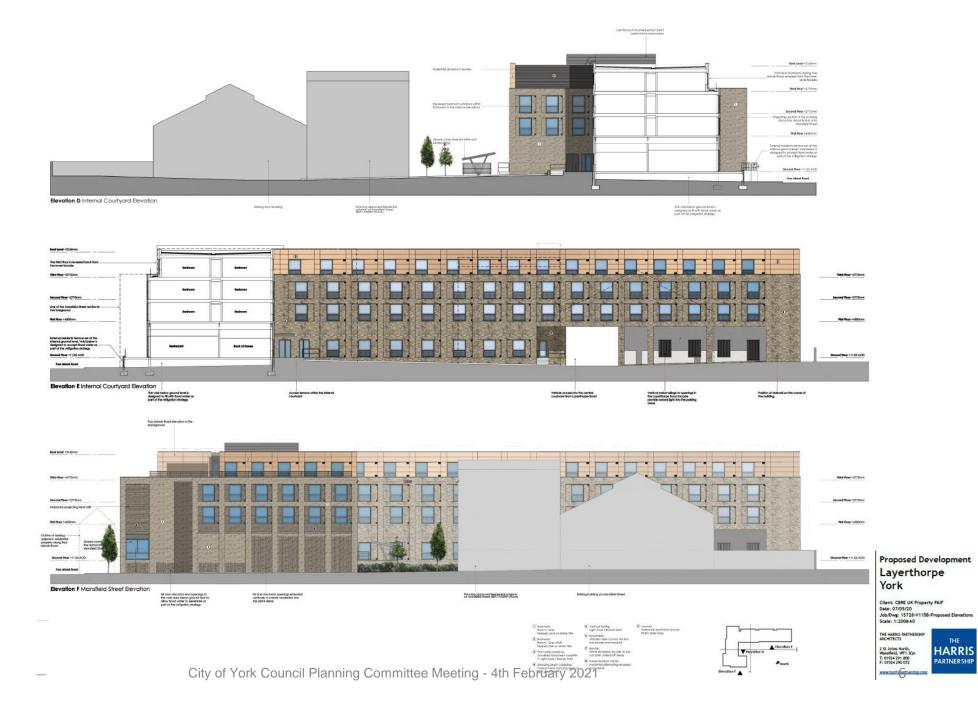
Proposed Development Layerthorpe York

Cilent: CBRE UK Property PAIF Date: 07/05/20 Job/Dwg: 15728-V114C-Proposed Elevatio Scale: 1:200@A0

2 St Johns Horth, Wakefield, WF1 3QA T: 01924 2ls, 800 F: 01924 290 072

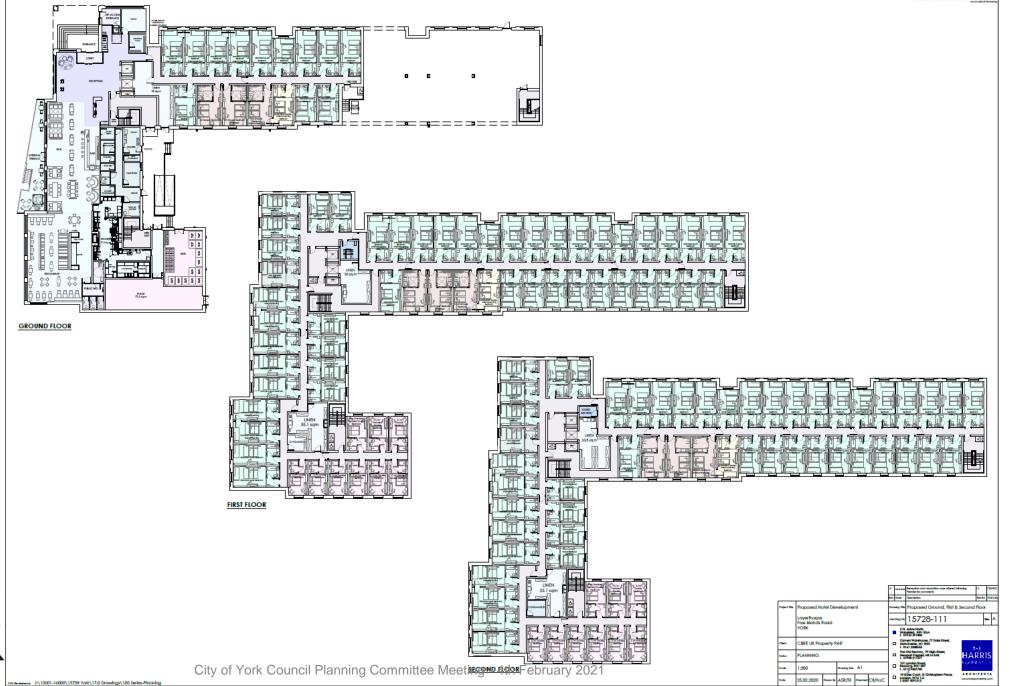


Proposed Elevations D, E and F



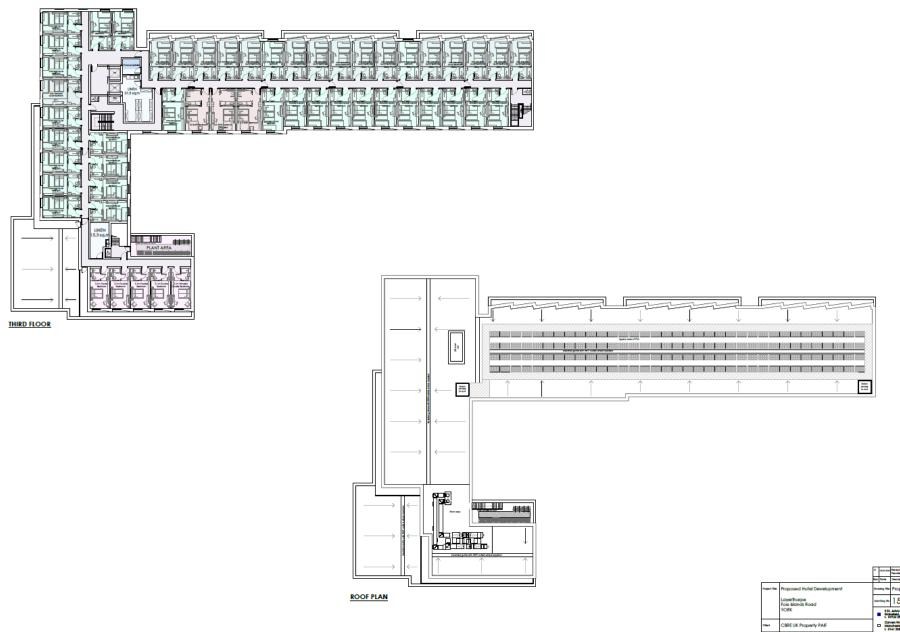


Proposed Ground, First and Second Floors





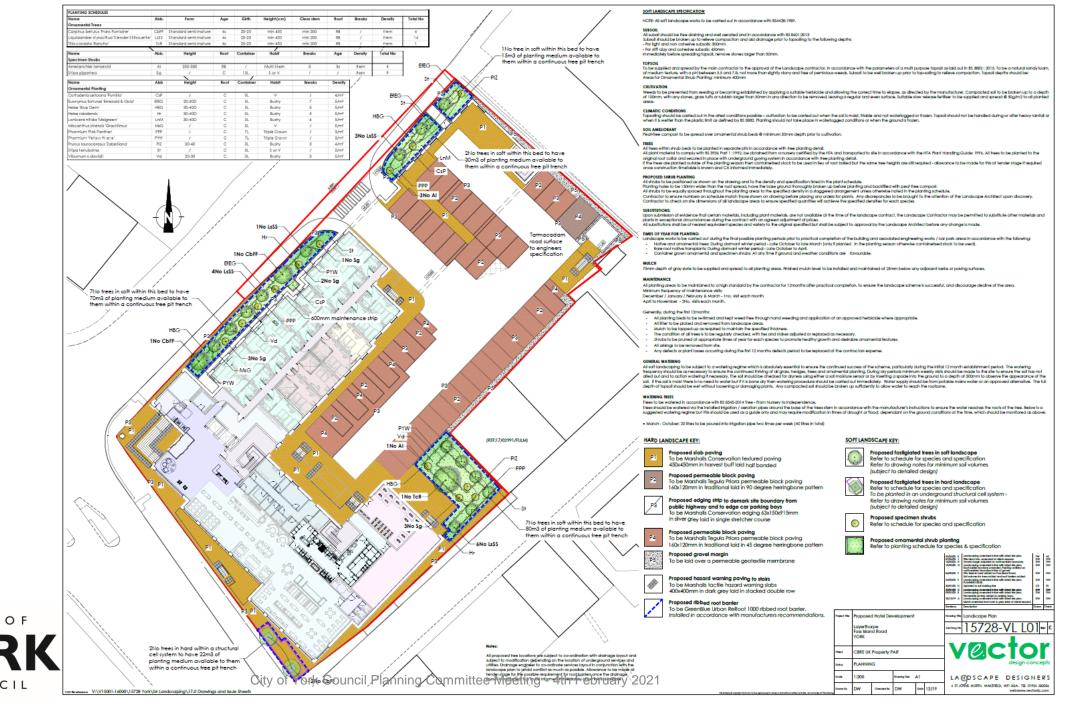
Proposed Third Floor and Roof Plan





City of York Council Planning Committee Meeting - 4th February 2021

Proposed Landscape Plan



Visualisation – View from Foss Islands Road





City of York Council Planning Committee Meeting - 4th February 2021

Visualisation – View from Foss Islands Road (2)





Visualisation – Layerthorpe (1)





Visualisation – Layerthorpe (2)







Visualisation – Layerthorpe (3)





Visualisation – View from Jewbury





Proposed Development - Layerthorpe Road, York
Client: CBRE UK Property PAIF
Dete: 07/04/20
Job/Dwg: 15728 CGI 01A
PARTNERSHIP

Visualisation – View from Jewbury (2)





Visualisation – View across River Foss from Kings Pool







Visualisation – Entrance Fronting Foss Island Road





Proposed Development - Layerthorpe Road, York
Client: CBRE UK Property PAIF
Dete: 07/04/20



Visualisation – View from City Walls





Visualisation – View from City Walls (2)



